


#### Coal Basin History; Geology, Mining, Reclamation

#### You have to know the past to understand the future



- Carl Sagan

## **Geology and Coal Basin**



 Welcome to planet Earth, a wonderful but not entirely stable place to live."
-Craig Childs

- Mancos Shale; Cretaceous deep ocean, fine grained sediment;
- MesaVerde Formation
  - Late Cretaceous intercoastal and near coast inter-bedded coal, sandstone shale development
- Nearby Elk Mountains mountain building pushes sediments upwards

## **Geology and Coal Basin**



 Physical geography and geology are inseparable scientific twins. <u>Sir Roderick Murchison</u>, 1857

- -Following mountain building episodes, erosion and mass wasting become dominant land-forming processes in Coal Basin.
  - Dutch Creek debris flows
  - Incised creeks
  - Sediment laden runoff











- Late 1800's
  - John Osgood develops Coal Basin Mine
    - Located near headwaters of Coal Creek
  - Coal Basin Mine operates until about 1908
    - Rail and town site remnants still visible
    - Coal refuse located in and adjacent to Coal Creek floodplain

- 1956 Mid Continent Coal and Coke Company begins operations;
- Underground mining and coal cleaning operations;
- Five underground mines developed over span of about 10 years;
- Operations cease in 1991

- Each mine built at about 10,000 elevation;
- Each mine had about 4 entries and fan entries;
- Entry areas (face-up) developed by excavating mountain to create highwalls;

waste downcast over slope;

Coal mined by room and pillar and longwall methods;

- Coal hauled from entries to preparation plant for cleaning;
- Need for facilities space and coal refuse deposition results in channelization of Dutch Creek;
- About 15 miles of haul roads;
- Over-the-road hauling substantially replaced by Rock Tunnel beltline system in mid-'80's;

 Continued coal cleaning requires construction of (second large) Sutey Coal Refuse Disposal Facility;

 Mine makes water. In later years mine water discharged at Rock Tunnel entry to treatment ponds;

 1977 Federal Surface Mining Control and Reclamation Act (SMCRA) enacted;

– State Primacy;

- About 1984 Mid-Continent Resources issued a permit by Colorado;
- Numerous operational and environmental issues;
- Numerous citizen complaints

 From late '80's through 1993, lots of Federal / State / Company / Local Public Interest Group jostling to resolve site issues.

• A story unto itself, the upshot is:

- MCR files bankruptcy in February, 1992;
- The operating permit is revoked in August, 1992, MCR ordered to complete reclamation;
- Reclamation bond is forfeit by Colorado in September, 1993;
- First of a number of lawsuits between State and MCR initiates in September, 1993;
- State begins reclamation work in 1994.

#### **Coal Basin Environmental History**

#### **Environmental Issues Driving Reclamation**


- Sedimentation from Mining Related Facilities
  - Road System
  - Facilities Area (Confluence Coal and Dutch Creeks)
  - Mine Bench Outslopes
  - Coal Basin Town Refuse

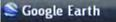
Coal Basin Environmental History Environmental Issues Driving Reclamation

- 'Contaminants'
  - Underground Storage Tanks
  - Diesel Stained Soils;
- Old Refuse Pile Instability (Confluence Coal and Dutch Creeks);

Dutch Creek Diversion Instability




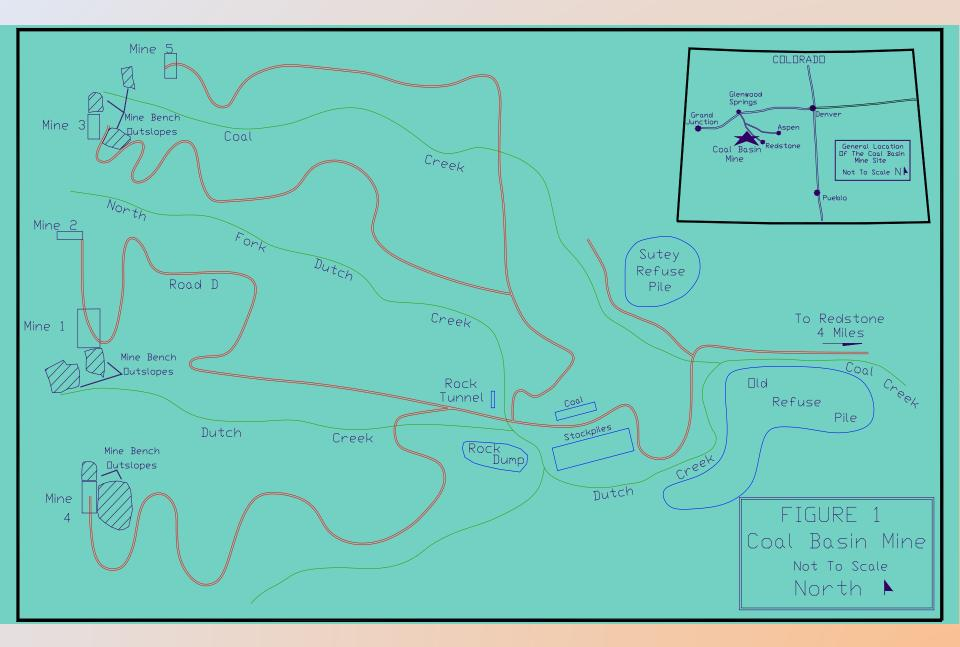




分類

File Edit View Tools Add Help





# **Coal Basin Environmental History**


#### Road Reclamation











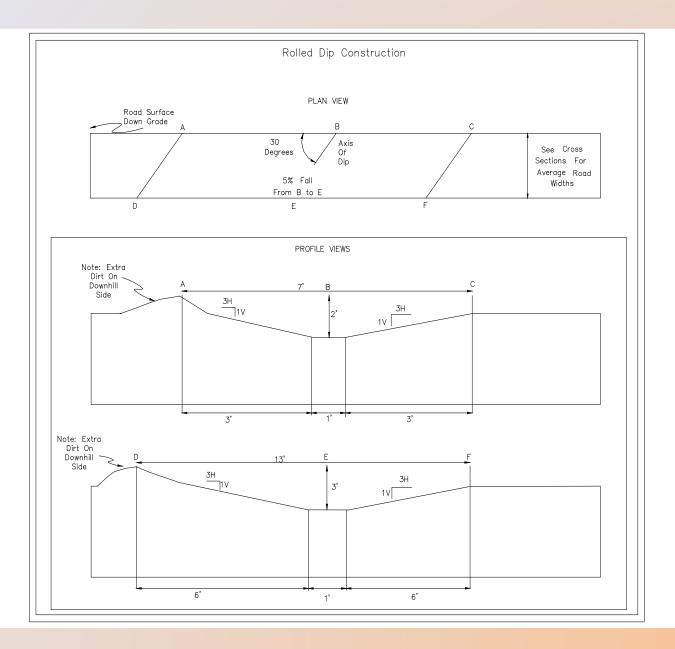















## **Coal Basin Environmental History**

#### Mine Entry Area Reclamation
















## **Coal Basin Environmental History**

## Mine Bench Outslope Reclamation

















































































# **Coal Basin Environmental His**


### Refuse Pile and Other Sediment Control Reclamation Projects










































# **Reclamation Funding**

#### **Primary Reclamation Funding**

- Reclamation Bond @ \$2.5 Million
- Work in Lieu of Cash @ \$500,000

#### **Supplemental Funding**

- OSM Civil Penalty Grant (Dutch Creek Diversion) @ \$110,000;
- AML Fund (Old Refuse Pile) @ \$437,000;
- AML Fund (Coal Basin Town Refuse Pile) @ \$135,000;
- CWA (319) Fund (Outslopes) @ \$196,000;
- USFS, WRNF (Outslopes) @ \$50,000;
- Colo. Dept. Ag (Weed Control) @ \$ 6,000

• TOTAL @ \$3,000,000

• TOTAL @ \$934,000

## **Coal Basin Environmental History**

- My Soap Box (What I've Learned):
  - Understand the Environment at Coal Basin and Work With its Unique Character;
  - Exceptionally Dynamic and Mobile System;
  - Graze Only After Substantial Maturity and Diversity Established;

## **Coal Basin Environmental History**

• My Soap Box (What I've Learned), Cont'd:

Build Micro Climates;

Disperse Water at Every Opportunity;

 "Soils" and Remnant Refuse Respond to Addition of Organic Matter;